Where in Georgia are these rivers?

- Chattahoochee River
 - Savannah River
 - Flint River

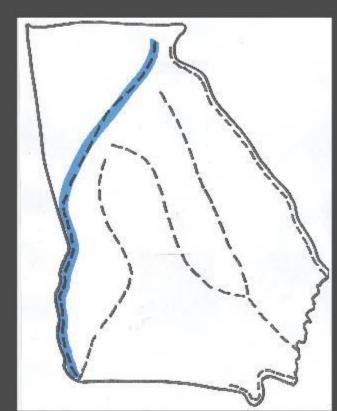
What regions do these rivers flow through?







- * Begins in the Blue Ridge Region
- * Flows through Blue Ridge, Piedmont, and Coastal Plain Regions
- * Joins the Flint River in South Georgia






* Forms part of the

western border of Georgia

* The river runs for a total of 434 miles!




Chattahoochee River



- The Chattahoochee River beginsin the Blue Ridge Mountains of Northeast Georgia.
- It flows 430 miles through Georgia. The river flows through the capital city of Atlanta.
- This river is the main source of water for over half of Georgia's population.
- Eventually, the Chattahooche River joins the Flint River in Southwest Georgia.

What Does Chattahoochee Mean?

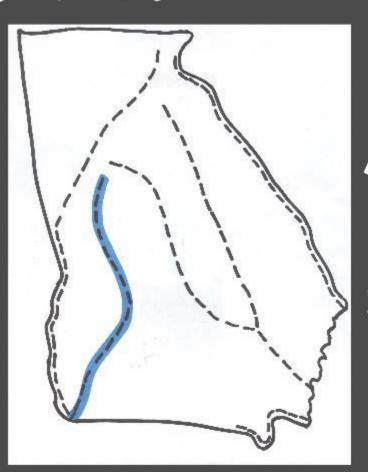
- Chattahoochee is Creek Indian for "flowered stones".
- The word chatto, which means stone, and the word hooche which means flowered or designs like flowers.
- The river was located by Chattahoochee Old Town. The Creek settlement named the river after the settlement.








- * Begins below the Chattahoochee River
- * Flows through the Piedmont and Coastal Plain Regions
- * Joins the Chattahoochee River in South Georgia






* Begins south of Atlanta, the capital of Georgia

* The river runs for a total of 344 miles!



Flint River




 The Flint River begins at Atlanta Hartsfield-Jackson International Airport with the upper portion of the river flowing through the Georgia Piedmont region.

Below the Fall Line(
 where waterfalls usually
 begin) the river flows
 through soft, sandy
 limestone that make up
 the Coastal Plain.

Another "Creek" River

- The Creek Indian name for the river was Thronateeska, which meant flint-picking-up place.
- Flint is a hard form of rock and was used for making arrowheads or spear points.
 It was highly valued.
- The name comes from the Creek word ronoto, which means flint, and hachi, which means stream.







* Begins in northeast

Georgia

* Flows through

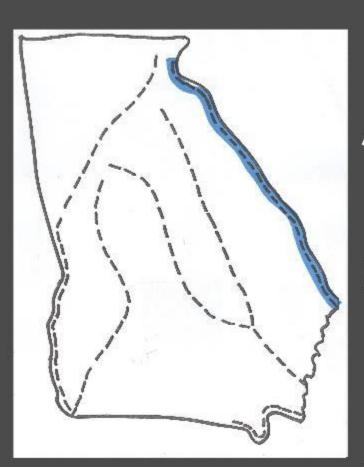
Piedmont and Coastal

Plains Regions

* Forms part of

Georgia's eastern

border





* Flows into the Atlantic Ocean

* The river runs for a total of 301 miles!



Savannah River

- The Savannah River begins as a stream in the Blue Ridge Mountains.
- The Savannah River forms most of the border between the states of South Carolina and Georgia. It is around 301 miles long. The river eventually flows into the Atlantic Ocean.
- Two major cities are located along the river, Savannah, Georgia, and Augusta, Georgia. They were the central part of English Settlements in early Georgia history.
- In 1733, James Oglethorpe built the first Georgia settlement in Savannah.

 Savannah means "River of the Shawnees," named after the remaining part of the Shawnee Indian tribe that lived on the river in early Colonial days.

 The Savannah River is now one of Georgia's largest and longest waterways.

